# **FRAMES** pilots

Interreg

North Sea Region

**Pilots** 

WP3

WP4

Kent (UK)

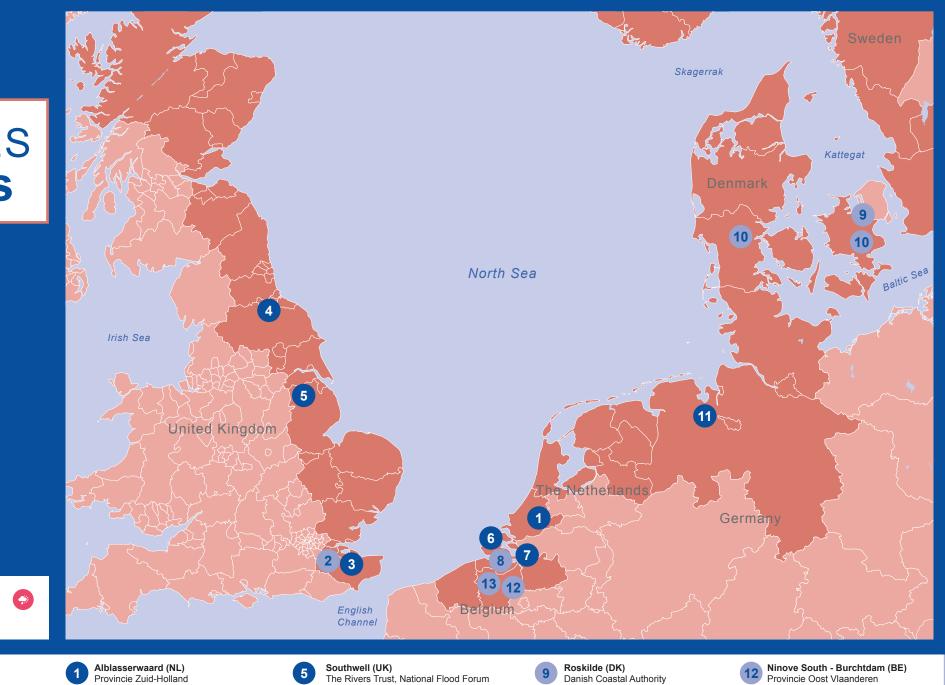
3

Kent County Council

Lustrum Beck (UK)

Upper Darent (UK) The Rivers Trust, National Flood Forum

The Rivers Trust, National Flood Forum



Floodproof electricity grid Zeeland (NL)

Provincie Zeeland, Rijkswaterstaat

Provincie Zeeland

Reimerswaal (NL)

Sloegebied (NL)

Provincie Zeeland

6

Denderleeuw (BE)

Universiteit Gent

Wesermarch (DE) Jade Hochschule, Oldenburgisch-Ostfriesischer Wasserverband

Vejle & Solrød-Køge (DK) Danish Coastal Authority

11



## Benefits MLS for national climate adaptation strategies

	National Adaptation Strategy (NAS)	How can MLS improve the NAS and local/regional/national activities
BE	The National Adaptation Strategy describes the main climate change impacts, the existing adaptation responses, a roadmap to a future National Adaptation Plan (NAP) and policy guidelines for adaption.	Resilience will become a main political chapter in the White Paper on Spatial Planning of Flanders. MLS is the central concept of the Flemish river basin management plans such as the Sigma plan (a plan to reduce the risk of floodings in the Schelde region).
DE	The Federal Government adopted the German Strategy for Adaptation to Climate Change. The implementation of the EU Floods Directive according to federal states working group on water related issues (LAWA) is based on the holistic concept of risk management, including preventrion, emergency management and aftercare.	MLS is already considered as the base for flood risk management under a changing climate. Activities in FRAMES will emphasize the importance of focusing on the 2nd to 4th layer with the same priority as layer 1, fostering the integrative aspect.
DK	The Ministry of Environment and Food implements the EU Floods Directive, performed by the DCA. Central to climate change adaptation efforts is a strong interaction between state and municipalities. Municipality plans include a flood risk mapping and priorities for the local climate change adaptation measures.	The DCA are responsible for the appointment of flood prone areas and the preparation of flood hazard and flood risk maps. Municipalities that have designated areas of potential significant flood risks are responsible for the formulation of risk management plans. As MLS considers the same three focus areas as the flood risk management plans (protection, spatial planning and emergency response) the FRAMES project harmonises with the EU Floods Directive and shows parallelism to flood risk management.
NL	The National Waterplan comprises climate adaptation strategies to protect the Netherlands from (coastal and river) flooding, to work towards climate resilient urban areas and to ensure adequate supplies of freshwater for generations ahead. The Waterplan is implemented by the National Deltaprogramme.	The National Water Plan states that the measures required to comply with the updated flood safety standards must be realized before 2050. The National Water Plan's preferred strategy for achieving the flood safety standards is the MLS approach.
UK	The Water Framework Directive and the Habitats Directive as well as the Climate Change Act and national Flood Risk Management Policy and Strategy all consider different aspects of MLS as well as wider issues such as Climate Change and are overseen and delivered by different combinations of National Government (including the Environment Agency), Local Government and private sector partners (including charities).	Expanding current approaches to include catchment planning and emergency planning (level 2 – spatial planning) and community resilience (level 4) will enable a more sustainable approach to flood risk management and more effective working between different partners. Adopting all levels of MLS will enable future investment to deliver multiple benefits and contribute to the delivery of other priorities including biodiversity and climate change and create opportunities to further apply and develop learning from existing partnerships, programmes and projects.



Transnational focus group Danish Coastal Authority Rivers Trust Jade Hochschule

## Alblasserwaard (NL) Provincie Zuid-Holland

#### WP3 A3 Catchment management

- Combining spatial/economic planning with reduction of effects of flooding
- Adopt evacuation models
- Calculation models and spatial plans that integrate evacuation



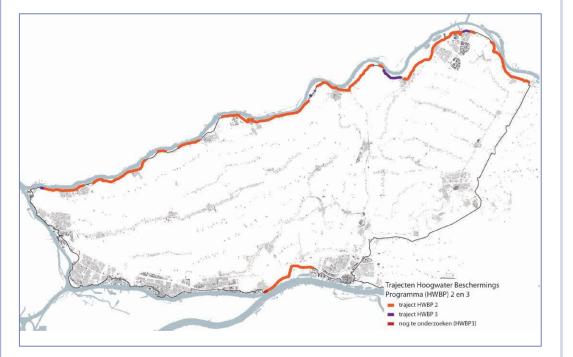
## Kent (UK) Kent County Council

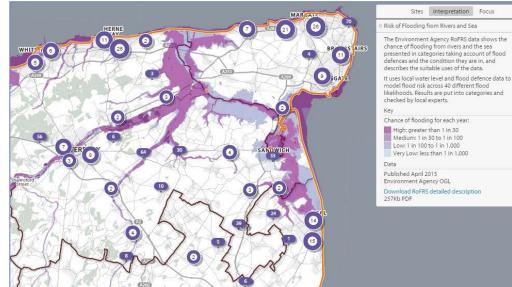
## **WP4 A4**

Applying MLS to Critical Health and Social Care Infrastructure and Service Delivery

#### Transnational focus group Universiteit Gent Veiligheidsregio Zeeland Rijkswaterstaat

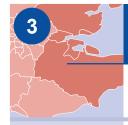
- Mapping critical health/social care infrastructure
- Stress test on health/social care infrastructure and service delivery (layer 2, 3 and 4)
- Joint qualitative assessment and adjustment of health emergency resilience plans and measures
- Adoptable health/social care flood resilience model





Resilience targets: 1 - 300.000 inhabitants 2 - 10 communities Resilience targets: 1 - 100 inhabitants

2 - 260 social/health care stakeholders

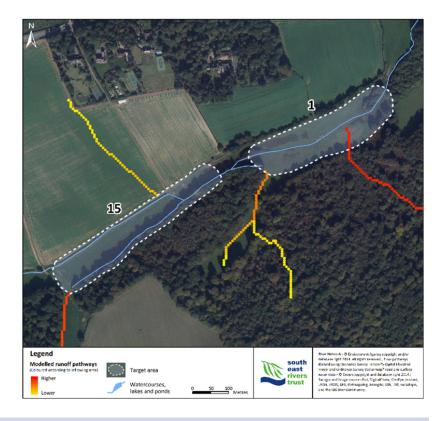


Transnational focus group Provincie Oost-Vlaanderen Universität Oldenburg Provincie Zuid-Holland

## **Upper Darent** The Rivers Trust, National Flood Forum

#### WP3 A3 Catchment management

- Modeling and mapping of potential natural flood management solutions
- Develop solutions with landowners, communities and partners
- Design and deliver solutions to reduce risk
- Develop flood groups and local action plans



Resilience targets: 1 - 1.000 inhabitants





## Lustrum Beck The Rivers Trust, National Flood Forum

#### WP3 A3 Catchment management

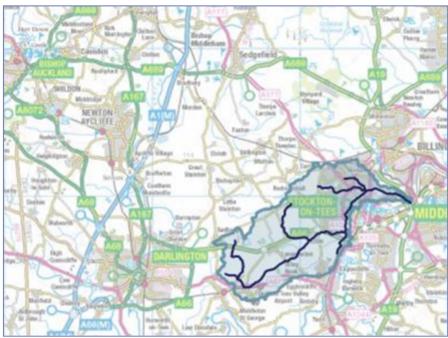
Transnational focus group Provincie Zuid-Holland Danish Coastal Authority HZ University of Applied Sciences

- Modeling and mapping of potential natural flood

management solutions

- Develop solutions with landowners, communities and partners
- Design and deliver solutions to reduce risk
- Develop flood groups and local action plans

#### Lustrum Beck Catchment (trib of Trees)



Resilience targets: 1 - 19.010 inhabitants

2 - 20 NG-stakeholders and 500 inhabitants



#### Transnational focus group Provincie Zeeland Universiteit Gent Jade Hochschule

# The Rivers Trust, National Flood Forum

#### WP3 A3 Catchment management

Southwell

- Modeling and mapping of potential natural flood management solutions
- Develop solutions with landowners, communities and partners
- Design and deliver solutions to reduce risk
- Support existing flood group to develop local action plan



## **Flood proof electricity grid** Provincie Zeeland

#### WP3 A4 Pilots vital infrastructure

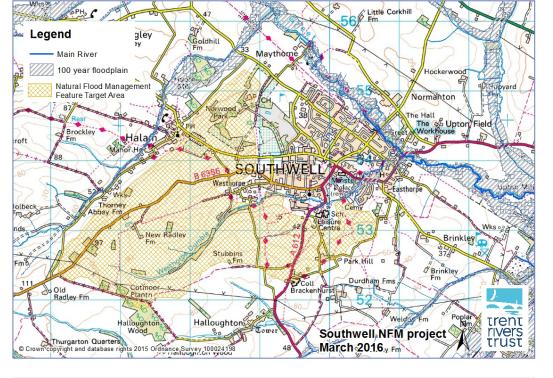
Transnational focus group Danish Coastal Authority Provincie Oost Vlaanderen Jade Hochschule HZ University of Applied Sciences Veiligheidsregio Zeeland

- Inventory of requirements for a flood proof electricity grid
- Flood proof grid spatial planning measures (layer 2)
- Duplicable spatial measures model for resilient NSR electricity grids



Resilience targets: 1 - 381.182 inhabitants

2 - 1 electricity grid operator



Resilience targets: 1 - 6.000 inhabitants

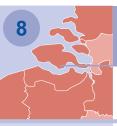
2 - 8 NG-stakeholders targeting 500 inhabitants



## **Reimerswaal** Provincie Zeeland, Rijkswaterstaat

#### WP3 A4 Pilots vital infrastructure

- Transnational focus group Kent County Council Danish Coastal Authority Universitat Oldenburg HZ University of Applied Sciences Veiligheidsregio Zeeland
- Mapping of vital infrastructure (roads, rail, electricity) that submerges during a flood
  Inventory of submergence preventive spatial measures -
- cost/effectiveness (layer 2)
- Adoptable (GIS) tool with submergence preventive measures for flood prone regions



## **Sloegebied** Provincie Zeeland

WP3 A4 Pilots vital infrastructure

Transnational focus group Danish Coastal Authority Rivers Trust Universiteit Gent HZ University of Applied Sciences Veiligheidsregio Zeeland

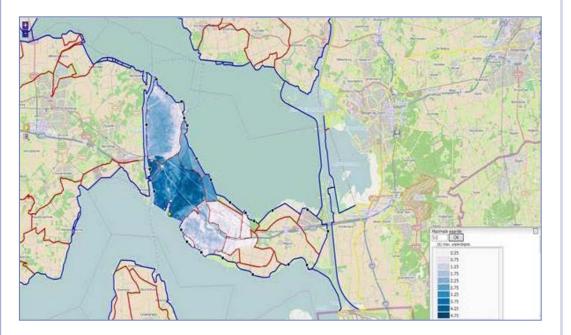
- Mapping of industrial zone and workshops with businesses

on consequences of flooding

- Exploration of use as area as evacuation area for nearby

residential area

- Evacuation model that combines industrial and residential areas



Resilience targets: 1 - 22.260 inhabitants 2 - 2 infrastructure operators



Resilience targets: 1 - no inhabitants - industrial 2 - 10 companies



Transnational focus group Kent County Council Rivers Trust HZ University of Applied Sciences **Roskilde** Danish Coastal Authority

#### WP4 A6 Recovery after severe flooding

- Analysis of stakeholder recovery capacity after severe flooding
- Improvement of stakeholder flood recovery process
  - to reduce costs/resources (layer 4)
- Adaptable flood recovery model that provides cost-effective best practices for flood prone areas



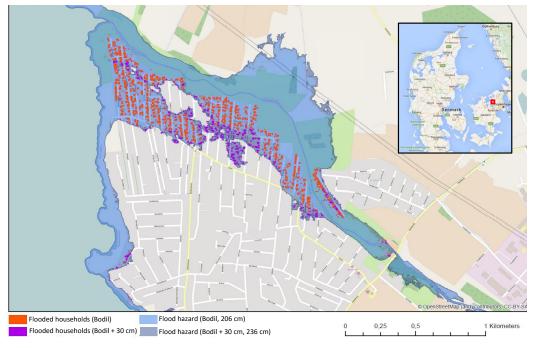
# Vejle & Solrød-Køge Danish Coastal Authority

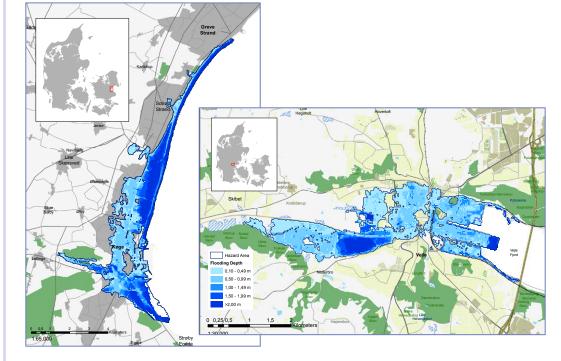
## WP4 A5

MLS concept applicability in areas without conventional flood protection

- Transnational focus group Kent County Council Rivers Trust Universität Oldenburg
- Apply Adaptive Dynamic Pathways Policy to test applicability of MLS for flood prone areas without conventional protection (layer 1)
- Guidance and workshops for communities in region







Resilience targets: 1 - approx. 600 inhabitants

2 - 11 homeowners associations

Resilience targets: 1 - 25.000 inhabitants 2 - 40 businesses



WesermarschJade Hochschule, Oldenburgisch-Ostfriesischer Wasserverband

WP3 A2 Contingency exercises and planning

Transnational focus group Provincie Zeeland Danish Coastal Authority HZ University of Applied Sciences

- Contingency planning workshops with regional stakeholders (layer 2 and 3)
- Contingency plan, spatial plan and exercises for flood prone areas
- Smart linking of urban and rural drainage



# Ninove South-Burchtdam Provincie Oost Vlaanderen

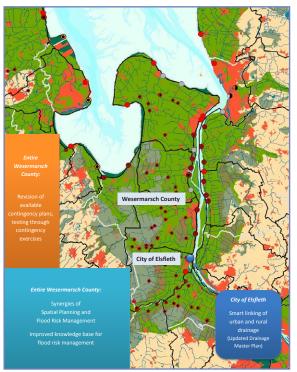
# WP4 A3

Pilots community resilience workshops

Transnational focus group Provincie Zuid-Holland Danish Coastal Authority Kent County Council

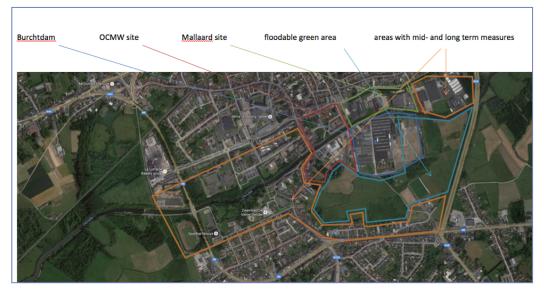
- Inventory of effective MLS measures in urban flood prone area
- Incorporating spatial, evacuation and recovery measures at Burchtdam site (layer 2,3 and 4)
- Community resilience business cases for flood prone urban areas

#### FRAMES – Pilot Areas Jade Hochschule (Wesermarsch Region)



Resilience targets: 1 - 89.000 inhabitants 2 - 20 regional fora

#### Burchtdam



Resilience targets: 1 - 3.000 inhabitants 2 - 25 businesses

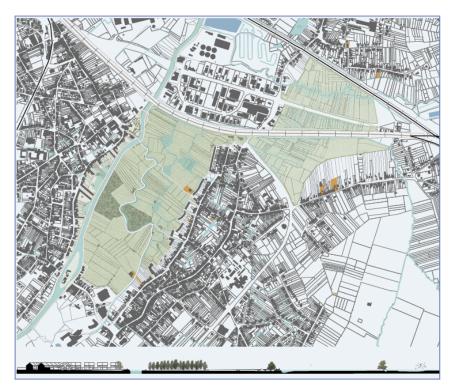


Transnational focus group National Flood Forum Danish Coastal Authority Kent County Council

## **Denderleeuw** Universiteit Gent

WP4 A3 Pilots community resilience workshops

- Setup of self-relational actor-networks using urban site as Urban Water Livings Labs
- Identification of key stakeholders for self-reliant water management
- Realisation of shared stakeholder method for self-reliant water management (layer 3 and 4)
- Adoptable model of bottom-up flood prone area as a living lab approach



Resilience targets: 1 - 15.000 inhabitants 2 - 100 workers / 15 stakeholders

### **Observer letter**

METROPOLREGION N O R D W E S T

Metropolregion Nordwest, Bahnhofstr. 37, 27749 Delmenhorst

To whom it may concern

Metropolregion Bremen-Oldenburg im Nordwesten e.V.

1. Vorsitzender Landrat Jörg Bensberg

Geschäftsführerin Dr. Anna Meincke

Geschäftsstelle Bahnhofstraße 37 27749 Delmenhorst

Telefon 04221 99-1901 Telefax 04221 99-1900 info@metropole-nordwest.de www.metropole-nordwest.de

> Contact: Dr. Anna Meincke 04221-99 1904 23/06/2015

Observer letter – FRAMES project

Dear Sir or Madam,

In my capacity of managing director of Metropolregion Bremen-Oldenburg im Nordwesten e. V., I support the FRAMES project proposal, being developed by the Province of South-Holland (lead beneficiary) for submission under the first call for applications of 2015 of the Interreg V B North Sea Region Programme.

The proposed project activities and results are relevant for our organisation. We will support the project through our participation in project activities like workshops and visits and we are prepared to review the project throughout the project execution.

Yours sincerely,

Metropolregion Bremen-Oldenburg im Nordwesten e. V.

Duna Minde

Dr. Anna Meincke

Vereinsregister-Nr. VR 201105 Amtsgericht Oldenburg

Bankverbindung: Kreissparkasse Syke IBAN DE692915 170011100444 66 BRLADE21SYK

The Senator for Environment, Urban Development and Mobility

The Senator for Environment, Urban Development and Mobility Contrescarpe 72 • 28195 Bremen

To whom it may concern



Jens Wunsch Fon +49 421 3 61-54 79 Fax +49 421 4 96-54 79 E-mail jens.wunsch@umwelt.bremen.de

Bremen, Germany, 24 / 02 / 2016

Letter of support – FRAMES project

#### Dear Sir/Madam,

In my capacity of project manager for Flood Risk Management of the Department for Flood Protection of The Senator for Environment, Urban Development and Mobility, I support the FRAMES project proposal, being developed by the Province of South-Holland (lead beneficiary) for submission under the second call for applications of 2016 of the Interreg V B North Sea Region Programme.

Bremen has to face potential threats from both, flood waters from inlands and storm surges from the North Sea. In the area of Bremen, 515,000 inhabitants, which equals 80% of the total amount of inhabitants, are potentially endangered by floods. To my knowledge this figures are unique for an individual site within the European Union.

Following the European Flood Directive, many sites have been reviewed in terms of flood risk. Being the directive a good instrument for larger scales, certain details fall through the cracks of being not relevant in terms of significance. On the other hand, Bremen follows the principle of an integrative approach to flood protection and therefore try to take the subject a step further. At present one of our aims is to create deeper knowledge of all activities, whether recreational or commercial, taking place in areas without or with lower level floodprotection infrastructure, such as allotment gardens and sport fields, and the possibly arising risks regarding to health and environment.

Dienstgebäude Ρ Hanseatenhof 5 28195 Bremen Hochgarage Am Brill

Bus / Straßenbahn Haltestellen 5. Hanseatenhof 5 Am Brill und 28195 Bremen Am Wall

Eingang

Poststelle T (0421) 361 2407 F (0421) 361 2050 E-mail office@bau bremen de



The proposed project activities and results are relevant for our organization. We will support the project through our participation in project activities like workshops such as the "FRAMES days", where required Stakeholder Meetings and visits. We are prepared to review the project throughout the project execution and we are willing to provide input whether trough experiences of a major city and its potential resources or any other inputs that might be helpful to the project.

Yours sincerely. Signature:

Place: Bremen, Germany Date: 24 / 02 / 2016

Name: Position: Company name:

Jens Wunsch Project Manager Flood Risk Management Free Hanseatic City of Bremen, The Senator for Environment, Urban Development and Mobility